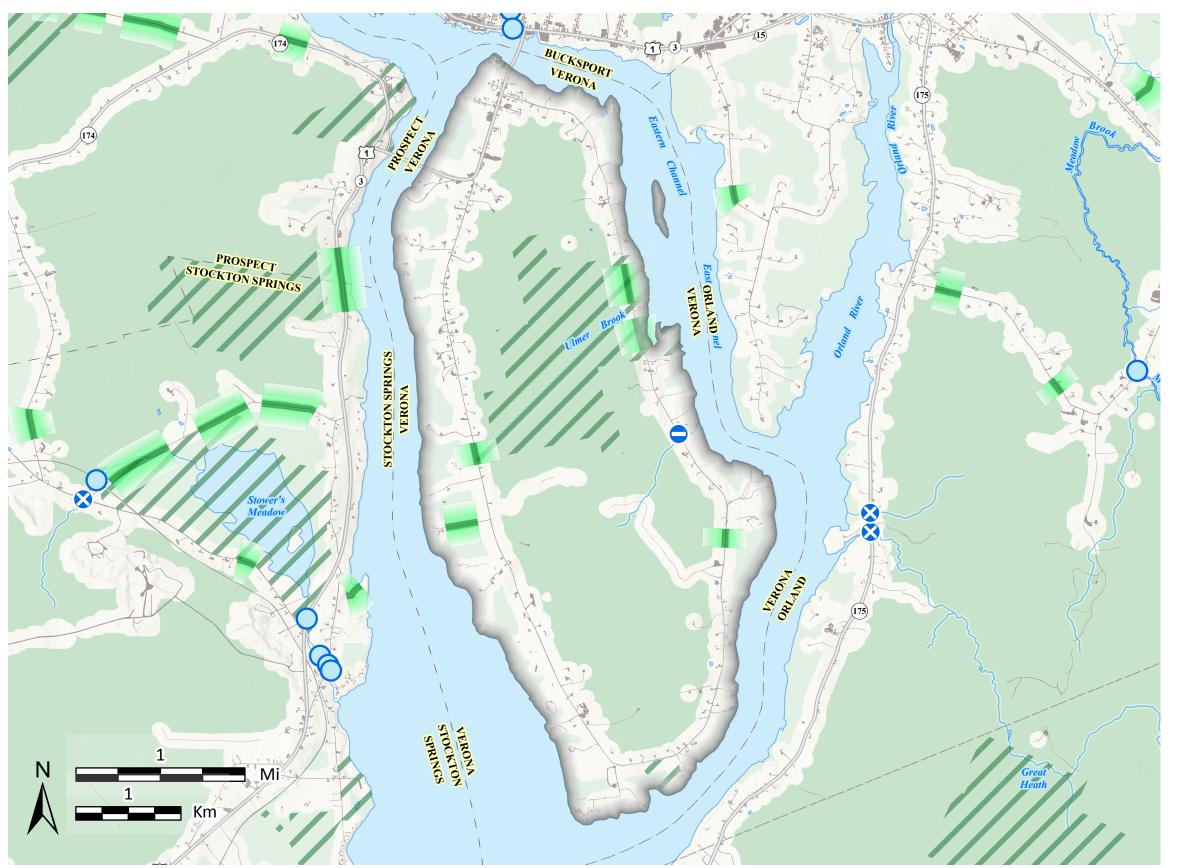
# Verona Island

# **Habitat Connectivity**



This map is nonregulatory and is intended for planning purposes only

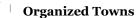


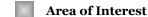


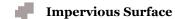
# Beginning with Habitat (BwH)

equips Maine communities, landowners, and conservation partners with tools to protect, restore, and connect important habitats and ecosystems in a changing climate.

www.beginningwithhabitat.org



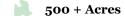




#### **Habitat Blocks**

Comprehensive Plan Review Criteria Rule (DACF Chapter 208) requires blocks >500 acres be considered important natural resources for town comprehensive planning.





Development Buffer

## **Habitat Connectors**

Likely Road Crossing Areas for Wildlife

## **Conserved Lands**

Fee and Easement Conservation Land

TOWNSHIP BOUNDARIES - ME
Office of GIS (2021)
IMPERVIOUS CCAP NOAA impervious land cover (2022)
HYDROLOGY - US Geological
Survey (2016)
UNDEVELOPED HABITAT BLOCKS &
CONNECTORS - ME Dep of Inland
Fisheries and Wildlife (2020)
ROAD STREAM CROSSINGS - ME
Dep. of Inland Fisheries and
Wildlife (2022)

CONSERVATION LANDS -ME Dept of Ag., Cons., and For., Land Use Planning Comm'n, ME Dep. of Inland Fisheries and Wildlife (2024)